

EXISTING OVERALL SITE PLAN

CLIENT INFORMATION:
DAN ZAHARONI
FROM THE EARTH
0250 CONSTELLATION BLVD., #2300A
LOS ANGELES, CA 90067
PH: (310) 617-6718
EMAIL: DANZ@ZAHARONI.COM

EMAIL: DANZ@ZAHARONI.COM

SITE INFORMATION - APN: 141-361-21

ZONING DESIGNATION = C1

FLOOR AREA RATIO = 0.63

SQ. FT. OF LANDSCAPE AREA = 3.245 SQ. FT.

SQ. FT. OF LOT = 39.204 SQ. FT.

SQ. FT. OF TOTAL BUILDING = 24.603 SQ. FT.

NUMBER OF ON-SITE PARKING STALLS = 24.603 SQ. FT.

EXISTING BUILDING HEIGHT = 49.511 LS = 24.511 SQ. FT.

DISTANCE BETWEEN BLOG. & HARBOR P.L. = 12.66"

DISTANCE BETWEEN BLOG. & ADAMS P.L. = 12.66"

DISTANCE BETWEEN BLOG. & ADAMS P.L. = 18.16"

18.16"

PROJECT: FROM THE EARTH - 2790 HARBOR BLVD. CONTENT: SITE PLAN & PROPERTY INFORMATION

PROJECT NO: 202X-CXXX

THE USE OF THESE DESIGNS, DF FOR WHICH THEY WERE PREPAR DOCUMENT AND ALL INFORMAT OTHER PUBLICATION BY ANY ME

ATTACHMENT 7

MO+RE

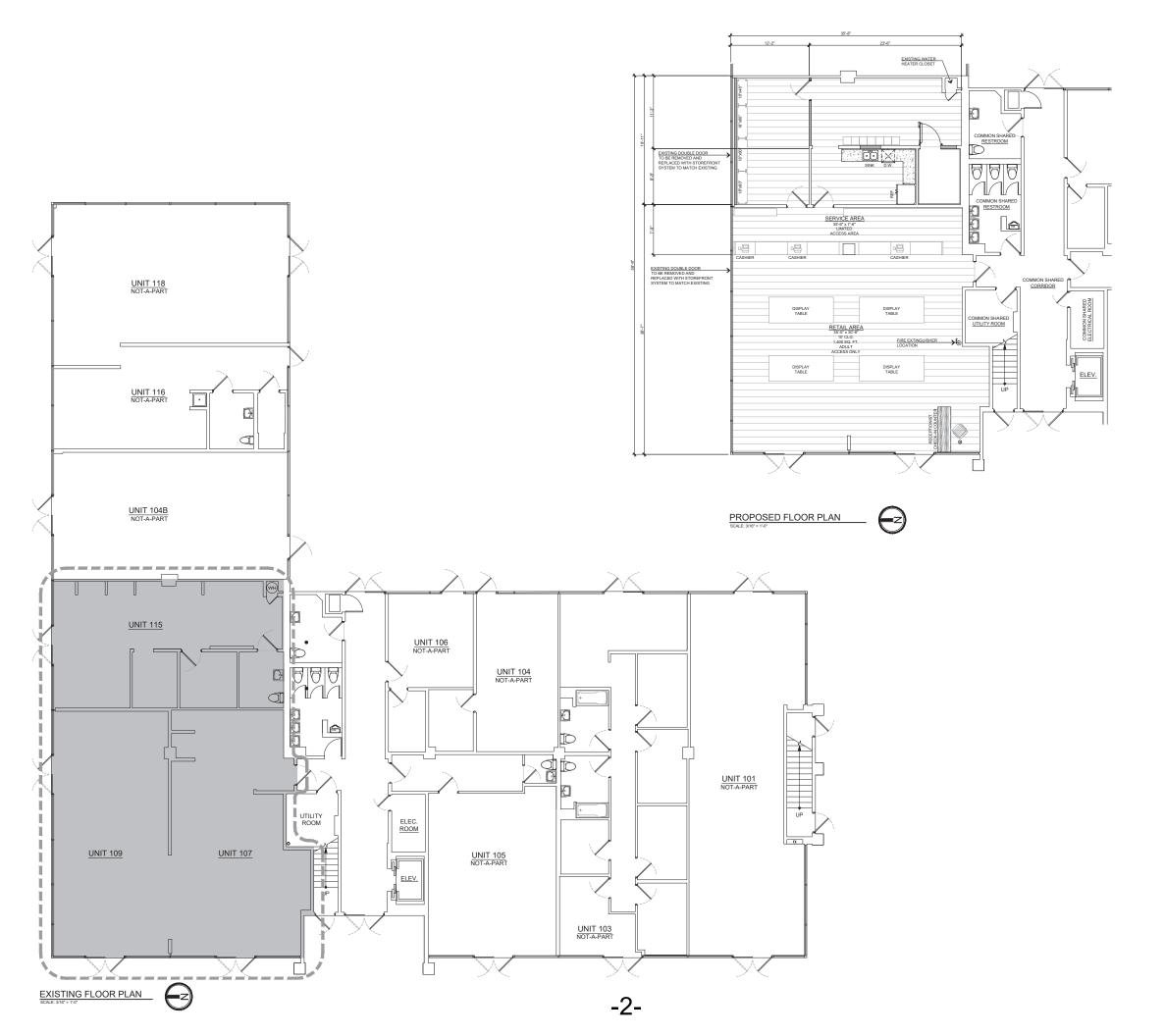
EMAIL:CONTACT@MOREDESIGN.US PH: (760) 598-7864 PROJECT DESIGNER: RIGOBERTO AVALOS REYES PROJECT ADDRESS: 2790 HARBOR BLVD. COSTA MESA, CA 92626 PARCEL NO.: 141-361-21 PROPERTY INFO:


SIGNATURE:


GOVERNING

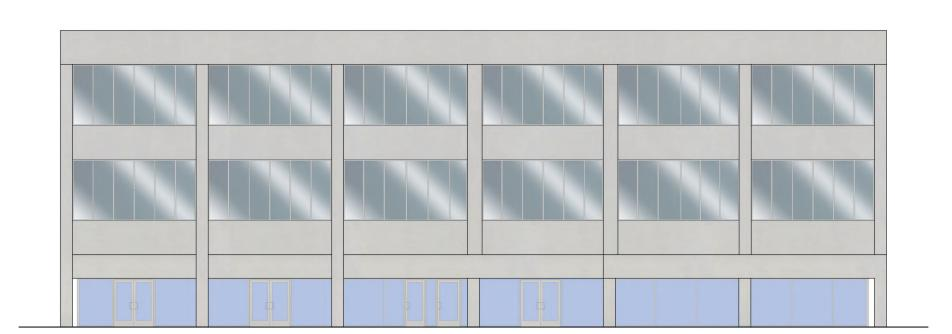
THESE PLANS SHALL COMPLY WITH THE 2019 CALIFORNIA BUILDING CODE WHICH ADDPTS THE 2019 GCMC, 2019 CPC, 2019 CEC, 2019 CGC, 2019 CRC AND THE 2019 EMERGY STANDARDS AS WELL AS MUNICIPAL CODE ON WHICH THE PROJECTS IT'S DEVELO

REVISION DATE











REAR ELEVATION - EAST





RIGHT ELEVATION - SOUTH



FRONT ELEVATION - WEST

